Multi-Sector General Permit Notice of Intent (NOI) Renewal





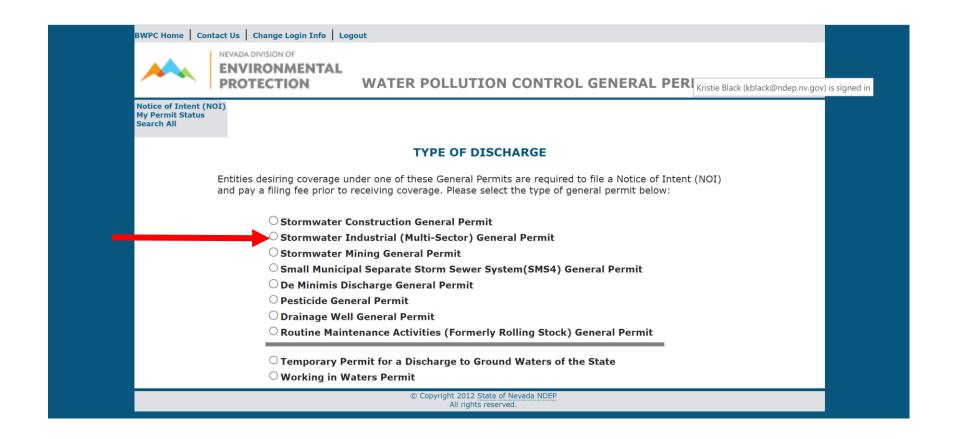
Water Pollution Control General Permits Database

Genpermits.ndep.nv.gov

*	NEVADA DIVISION OF ENVIRONMENTAL PROTECTION	WATER POLLUTION CONTROL GENERAL PERMITS SYSTEM	
	Online Genera NDEP has devel Applications. Th NDEP. It also al approximately 2	and Temporary Permits System – In an effort to improve our service to the public, opped an electronic process for the submission of the Notices of Intent (NOI) for Permit to NOI provides immediate confirmation that a permit application has been received by ows faster processing time for the regulated community. Currently, NDEP is managing 000 permittees annually under this program. Just follow the instructions below to electronically to NDEP.	
		UserName Password	
		Submit	
		Need to Create Username & Password? Create New Login	
		Forgot Password?	

If you do not already have a log in, please create one to begin.

Home Screen



Click here for the Multi-Sector General Permit NOI application

Introduction Page



WATER POLLUTION CONTROL GENERAL PERMITS SYSTEM

Notice of Intent (NOI) My Permit Status Search All

Notice of Intent (NOI) for Discharges under a Permit - NVR050000

EPA Region 9 is the permitting authority for NPDES permits for wastewater and stormwater discharges on Tribal lands in Arizona, California, Nevada and all Navajo Lands. <u>Please click here and visit EPA Region 9</u> website.

Submission of this Electronic Notice of Intent constitutes notice that the Permittee identified in this request intends to be authorized by a permit issued by the State of Nevada and has or will comply with the following:

- The Permittee has a copy of the Permit, Select the link below to <u>print a copy of the permit</u> for your records: <u>Stormwater Industrial (Multi-Sector) General Permit</u>
- 2. The Permittee will comply with all applicable permit conditions,
- 3. The Permittee understands that <u>implementation of any Pollution Prevention Plan or Best Management Plan (BMP)</u>, will begin at the time the permittee commences work on the project,
- 4. The Permittee understands that failure to submit the required fee and the original signed Certification Page within 30 days of this electronic submittal will result in failure for eligible coverage under a General Permit. The Certification Page must be printed at the end of this process; and
- 5. That <u>Nevada Administrative Code (NAC) 445A</u>, requires that a Permittee (discharger) who is covered under a general permit shall pay to the Director/Division an annual services fee on or before July 1 of each year that the discharger is covered under that permit.
- 6. <u>To Terminate coverage</u> of a General Permit, the Permittee must submit a Notice of Termination ("NOT") form when their facility no longer has any discharges as defined in Nevada's General Permit or EPA regulations at <u>40 CFR 122.26</u>, or when they are no longer the operator of the site.

AGREE (Continue)

© Copyright 2012 State of Nevada NDEP All rights reserved.

These provisions are important. Make sure to read and understand them.

Start Page

Please answer these questions.

Is This Project/Site Located in Whole or in Part on Tribal Lands? Ores No	
Is This A New, Continuous or Renewal Permit (Please select one of them below) New Permit Continue a Permit Application Renewal Permit	?
Enter Site ID (Just Number Without CSW-) :	Choose "Renewal Permit" to renew permit coverage for
Submit © Copyright 2012 State of Nevada NDEP	an existing site.

If you receive an error message, your site may not be associated with your username. Please contact anyone in the Stormwater Branch for assistance.

foreseeable future?	
(Please check either "Yes" or "No" in the appropriate box.)	
1. Application or disposal of process wastewater (unless otherwise permitted) Explanation: If permitted under another Bureau of Water Pollution Control Permit, then the permittee may qualify for the No Exposure Exclusion (i.e. waiver). Please reach out with any questions.	○ ● Yes No
2. Materials or products stored outside (except final products intended for outside use [e.g., new cars] where exposure to stormwater does not result in the discharge of pollutants) <u>Explanation</u> : Such as but not limited to drums, barrels, aggregate, sand, waste, and/or containers outside that are not in a storm-resistant shelter. Drums/barrels/tanks or containers in secondary containment, but not in a storm-resistant shelter are still considered exposed.	○ ● Yes No
3. Materials or products during loading/unloading or transporting activities Explanation: The loading or unloading of trucks that are not backed into a facility or under cover. Also, if materials or products are loaded/unloaded/transferred via forklifts, hand carts, hand trucks or loader. The mere conveyance between buildings of materials / products that would otherwise not be allowed to be stored outdoors, does not create a condition of exposure, provided the materials / products are adequately protected from precipitation and could not be released as a result of a leak or spill.	○ ● Yes No
4. Using, storing, or cleaning industrial machinery or equipment, and areas where residuals from using, storing, or cleaning industrial machinery or equipment remain and are exposed to stormwater <u>Explanation:</u> Includes any residuals or stains on the ground where equipment, machinery or vehicles are stored, used or cleaned in an exposed area.	○ ⑤ Yes No
5. Materials contained in open, deteriorated, or leaking storage drums, barrels, tanks, and similar containers	O Yes No
Explanation: This includes drums, barrels, tanks, or containers that are in secondary containment.	
6. Materials or products from past industrial activity <u>Explanation</u> : Areas that have old equipment or equipment parts, used barrels, drums, or totes waiting for pick up or being stored outside, etc.	O O Yes No
7. Waste material (except waste in covered, non leaking containers [e.g., dumpsters]) Explanation: Includes but not limited to old parts, refuse, scrap, and/or waste in open dumpsters or	O Yes No
bins,	
Bins. 8. Material handling equipment (except adequately maintained vehicles) Explanation: Adequately maintained vehicles, such as trucks, automobiles, forklifts, trailers or other general purpose vehicles found onsite—but not industrial machinery—which are not leaking or are otherwise a potential source of contaminants does not disqualify the permittee from no exposure. Includes any residuals or stains on the ground where equipment, machinery or vehicles are stored, used or cleaned in an exposed area.	○ • Yes No
8. Material handling equipment (except adequately maintained vehicles) Explanation: Adequately maintained vehicles, such as trucks, automobiles, forklifts, trailers or other general purpose vehicles found onsite—but not industrial machinery—which are not leaking or are otherwise a potential source of contaminants does not disqualify the permittee from no exposure. Includes any residuals or stains on the ground where equipment, machinery or vehicles are stored,	Yes No
8. Material handling equipment (except adequately maintained vehicles) Explanation: Adequately maintained vehicles, such as trucks, automobiles, forklifts, trailers or other general purpose vehicles found onsite—but not industrial machinery—which are not leaking or are otherwise a potential source of contaminants does not disqualify the permittee from no exposure. Includes any residuals or stains on the ground where equipment, machinery or vehicles are stored, used or cleaned in an exposed area. 9. Materials or residuals on the ground or in stormwater inlets from spills/leaks Explanation: Materials or products that could cause the property to have any contaminated soil and/or	Yes No O Yes No Yes No
8. Material handling equipment (except adequately maintained vehicles) Explanation: Adequately maintained vehicles, such as trucks, automobiles, forklifts, trailers or other general purpose vehicles found onsite—but not industrial machinery—which are not leaking or are otherwise a potential source of contaminants does not disqualify the permittee from no exposure. Includes any residuals or stains on the ground where equipment, machinery or vehicles are stored, used or cleaned in an exposed area. 9. Materials or residuals on the ground or in stormwater inlets from spills/leaks Explanation: Materials or products that could cause the property to have any contaminated soil and/or stormwater runoff. 10. Materials or products handled/stored on roads or railways owned or maintained by the discharger Explanation: The facility maintains or owns the road where the facility is located or the railway it uses	Yes No O Yes No Yes No

This page will come up next. Please answer each question. These questions determine if you qualify for the no exposure certification waiver.

This page will come up next. Please fill it out completely. If you do not know the latitude and longitude, press the "Get Lat/Long" to auto populate. You may also input the coordinates manually. They must be in decimal degrees.

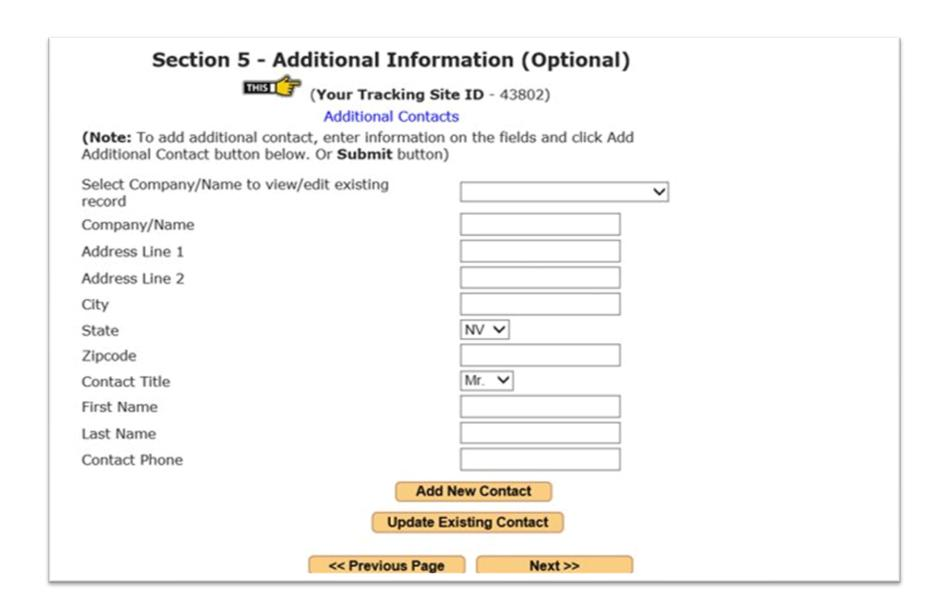
Site Name and Address Site Name and Address Site Name Address Ine 1 Address Ine 2 City State Discharge Information Name of Receiving Water and for Description of Discharge Location (limited to 150 characters) Proquency of Bochinge Estimated from in claims (first of if no flow) Estimated from in claims (first of if no flow) Estimated from in claims (first of if no flow) Estimated from in claims (first of if no flow) Estimated from in claims (first of if no flow) Estimated from in claims (first of if no flow) Estimated from in claims (first of if no flow) Estimated from in claims (first of if no flow) Estimated from in claims (first of if no flow) Estimated from in Calims (fir	Section	on 1 - Facility / Site Information	
Site Name Address Line 1 Address Line 2 City State Note: The Name Last Name Contact Title Pirit Name Last Name Contact Phone Contact Provin Gallow (Enter 0 if no flow) Estimated Begin Date (mm/dd/yyyy) Estimated Begin Date (mm/dd/yyyy) Estimated Begin Date (mm/dd/yyyy) Estimated Begin Date (mm/dd/yyyy) As applicable, enter the Location for Viewing SWPPP, BMP Plan, or the Location for No Exposure Walver (Required for Stormwater and Subsurface Disposal Permitting) Check if SWPP Info, is Same as Site Address Line 2 City State Address Fire 1 Address Fire 2 Contact Title First Name Last Name Contact Phone Cert Laft Longitude Longit		(Your Tracking Site ID -)	
Address Line 2 City State NV Zipcode Contact Title W First Name Last Name Contact Phone Email Discharge Information Name of Receiving Water and for Description of Discharge Location (limited to 190 characters) Frequency of Dostharge Estimated Begin Date (mm/dd/yyyy) Estimated Begin Date (mm/dd/yyy) Estimated Begin Dat	Site Name and Address		
Address Line 2 City State NV Zipcode Contact Title First Name Last Name Contact Phone Email Discharge Information Name of Accepting Water and for Description of Discharge Location (limited to 1910 character) Estimated Flow in Gallons (Enter of if no flow) Estimated End on Gallons (Enter of if no flow) Estimated End Date (mm/dd/yyyy) Estimated End Date (mm/dd/yyyy) Estimated End Date (mm/dd/yyyy) As applicable, enter the Location for Viewing SWPPP, BMP Plan, or the Location for No Exposure Walver (Required for Stormwater and Subsurface Disposal Permitting) —Check if SwWPP Info. is Same as Site Address Line 1 Address Line 1 Address Line 1 Address Line 1 Zipcode Contact Title Mill First Name Last Name Last Name Last Name Last Name Contact Phone Contact Phone Cet Lal Longitude Location / GIS Information Latitude Location / Gis Infor	Site Name		
City State Note Note Note Note	Address Line 1		
State Zipcode Contact Title First Name Last Name Contact Phone Email Discharge Information Name of Receiving Water and for Description of Discharge Location (limited to 150 characters) Frequency of Discharge Estimated Flow in Gallons (Enter 0 if no flow) Estimated Begin Date (mm/dd/yyyy) Estimated Begin Date (mm/dd/yyyy) As applicable, enter the Location for Viewing SWPPP, BMP Plan, or the Location for No Exposure Walver (Required for Stormwater and Subsurface Disposal) Permitting) Check if SWPPP Info. is Same as Site Address Line 1 Address Line 1 Zipcode Contact Title First Name Last N	Address Line 2		
Zipcode Contact Title First Name Last Name Last Name Contact Phone Email Discharge Information Name of Receiving Water and /or Description of Discharge Location (limited to 190 characters) Frequency of Discharge Estimated Flow in Gallions (Enter 0 if no flow) Estimated Begin Date (mm/dd/yyyy) Estimated Begin Date (mm/dd/yyyy) Estimated End Date (mm/dd/yyyy) Estimated End Date (mm/dd/yyyy) Estimated End Date (mm/dd/yyyy) As applicable, enter the Location for Viewing SWPPP, BMP Plan, or the Location for No Exposure Waiver (Required for Stormwater and Subsurface Disposal Permitting) Contact Title First Name Last Name Contact Title First Name Last Name Contact Phone Contact Phone Cert Laft Longitude Location / GIS Information Latitude Longitude Assessor's Parcel Number (APN) SIC Sector (to filter SIC codes): Selector (to filter SIC codes): Select	City		
Contact Title First Name Last Name Contact Phone Email Discharge Information Name of Receiving Water and for Description of Discharge Location (limited to 130 characters) Frequency of Discharge Estimated Flow in Gallons (Enter 0 if no flow) Estimated Begin Date (mm/dd/yyyy) Estimated End Date (mm/dd/yyyy) Estimated End Date (mm/dd/yyyy) Estimated Flow in Callons (Enter 0 if no flow) Estimated Flow in Callons (Enter 0 if no flow) Estimated Flow in Callons (Enter 0 if no flow) Estimated Begin Date (mm/dd/yyyy) Estimated Flow in Callons (Enter 0 if no flow) Estimated Flow in Callons (Enter 0 if no flow) Estimated Flow in Callons (Enter 0 if no flow) Estimated Flow in Callons (Enter 0 if no flow) Estimated Flow in Callons (Enter 0 if no flow) Estimated Flow in Callons (Enter 0 if no flow) Estimated Flow in Callons (Enter 0 if no flow) Estimated Flow in Callons (Enter 0 if no flow) Estimated Flow in Callons (Enter 0 if no flow) Estimated Incharge (Longhiude Location / GIS Information Letitude Longhiude Location / GIS Information Letitude Longhiude Assessor's Parcel Number (APN) SIC Sector (to filter SIC codes): Select One Schander Industrial Classification (SIC) Code: County County Causen City The County Causen City The County Causen City The County Causen City The County County Causen City The County C	State	NV •	
First Name Last Name Contact Phone Email Discharge Information Name of Receiving Water and for Description of Discharge Location (limited to 150 characters) Frequency of Discharge Estimated Brown Gallons (Enter of in of flow) Estimated Brown in Gallons (Enter of in of flow) Estimated Brown in Gallons (Enter of in of flow) Estimated Brown in Gallons (Enter of in of flow) Estimated Brown in Gallons (Enter of in of flow) Estimated Brown in Gallons (Enter of in of flow) Estimated Brown in Gallons (Enter of in of flow) Estimated Brown in Gallons (Enter of in of flow) Estimated Brown in Gallons (Enter of in of flow) Estimated Brown in Gallons (Enter of in of flow) Estimated Brown in Gallons (Enter of in of flow) Estimated Brown in Gallons (Enter of in of flow) Estimated Brown in Gallons (Enter of in of flow) Estimated Brown in Gallons (Enter of in of flow) Estimated Brown in Gallons (Enter of in of flow) Estimated Province (Enter Info in Same as Site As application of in Gallons (Enter Info in Same as Site Andress Line 2 Corp. Corp. Cart. In Gallons (Info in Same as Site Andress Line 2 Corp. Cart. In Gallons (Info in Same as Site Andress Line 2 Corp. Cart. In Gallons (Info in Same as Site Andress Line 2 Corp. Cart. In Gallons (Info in Same as Site Andress Line 2 Corp. Cart. In Gallons (Info in Same as Site Andress Line 2 Corp. Cart. In Gallons (Info in Same as Site Andress Line 2 Corp. Cart. In Gallons (Info in Same as Site Andress Line 2 Corp. Cart. In Gallons (Info in Same as Site Andress Line 2 Corp. Cart. In Gallons (Info in Same as Site Andress Line 2 Corp. Cart. In Gallons (Info in Same as Site Andress Line 2 Corp. Cart. In Gallons (Info in Same as Site Andress Line 2 Corp. Cart. In Gallons (Info in Same as Site Andress Line 2 Corp. Cart. In Gallons (Info in Same as Site Andress Line 2 Corp. Cart. In Gallons (Info in Same as Site Andress Line 2 Corp. Cart. In Gallons (Info in Same as Site Andress Line 2 Corp. Cart. In Gallons (Info in Same as Site Andress Line 2 Corp. Cart. In Gallons (Info i	Zipcode		
Last Name Contact Phone Email Discharge Information Name of Receiving Water and /or Description of Discharge Location (limited to 190 characters) Proquency of Discharge Estimated Flow in Gallons (Enter 0 if no flow) Estimated Begin Date (mm/dd/yyyy) Estimated Begin Date (mm/dd/yyyy) Estimated Begin Date (mm/dd/yyyy) Estimated End Date (mm/dd/yyyy) As applicable, enter the Location for Viewing SWPPP, BMP Plan, or the Location for No Exposure Waiver (Required for Stormwater and Subsurface Disposal Permitting) Check if SWPPP Info. is Same as Site Address Line 1 Address Line 2 CIty State Niv Zippode Contact Title First Name Last Name Contact Phone Cot Last Longitude Location / GIS Information Latitude Longitude Assessor's Parcel Number (APN) SIC Sector (to filter SIC codes): Schedul Foliassification (425 - General Warehousing and Storage (SIC) Code: County Casson City	Contact Title	Mr. ▼	
Discharge Information Name of Receiving Water and /or Description of Discharge Location (limited to 150 characters) Frequency of Discharge Estimated Flow in Gallons (Enter 0 if no flow) Estimated Flow in Gallons (Enter 0 if no flow) Estimated Flow flow in Gallons (Enter 0 if no flow) Estimated Flow flow in Gallons (Enter 0 if no flow) Estimated Flow in Gallons (Enter 0 if no flow) Estimated Flow in Gallons (Enter 0 if no flow) Estimated Flow in Gallons (Enter 0 if no flow) Estimated Flow in Gallons (Enter 0 if no flow) Estimated Flow in Gallons (Enter 0 if no flow) Estimated Flow in Gallons (Enter 0 if no flow) Estimated Flow in Gallons (Enter 0	First Name		
Discharge Information Name of Receiving Water and /or Description of Discharge Location (limited to 150 characters) Frequency of Discharge Estimated Flow in Gallons (Enter 0 if no flow) Estimated Begin Date (mm/dd/yyyy) Estimated End Date (mm/dd/yyyy) Estimated End Date (mm/dd/yyyy) As applicable, enter the Location for Viewing SWPPP, BMP Plan, or the Location for No Exposure Walver (Required for Stormwater and Subsurface Disposal Permitting) © Check if SwPPP Info. is Same as Site Address Line 1 Address Line 2 City State Zipcode Contact Title Min First Name Last Name Last Name Contact Phone Cet Laf Longitude Location / GIS Information Latitude Longitude Assessor's Parcel Number (APN) SIC Sector (to filter SIC codes): Select One Standard Industrial Classification (SIC) Code: Standard Industrial Classification (SIC) Code: Country Carson City Carson City Carson City	Last Name		<u> </u>
Discharge Information Name of Receiving Water and /or Description of Discharge Location (limited to 19 of Amarcters) Frequency of Discharge Estimated Flow in Gallons (Enter 0 if no flow) Estimated Begin Date (mm/dd/yyyy) Estimated End Date (mm/dd/yyyy) Estimated End Date (mm/dd/yyyy) As applicable, enter the Location for Viewing SWPPP, BMP Plan, or the Location for No Exposure Walver (Required for Stormwater and Subsurface Disposal Permitting) Check if SwPPP Info. is Same as Site Address Line 1 Address Line 1 Address Line 2 City State Zipcode Contact Title Min First Name Last Name Contact Phone Cet Latf Longitude Location / GIS Information Latitude Longitude Assessor's Parcel Number (APP) SIC Sector (to filter SiC codes): Select One- Sichardard Industrial Classification (SiC) Code: 4225 - General Warehousing and Storage Country Carson City Carso	Contact Phone		Fo
The composition of the content of th	Email		. •
Name of Receiving Water and /or Description of Discharge Location (limited to 130 characters) Frequency of Discharge Estimated Begin Date (mm/dd/yyyy) Estimated Begin Date (mm/dd/yyyy) Estimated End Date (mm/dd/yyy) Estimated End Date (mm/dd/yyy) Estimated End Date (mm/dd/yyy) Estimated End Date (mm/dd/yyy) Estimated End			
Name of Receiving Water and for Description of Discharge Location (limited to 130 characters) Frequency of Discharge Estimated Begin Date (mm/dd/yyyy) Estimated Begin Date (mm/dd/yyyy) Estimated End Date (mm/dd/yyyy) Estimated End Date (mm/dd/yyyy) Estimated End Date (mm/dd/yyyy) Estimated End Date (mm/dd/yyyy) Check if SWPPP Info. is Same as Site Address Line 1 Address Line 2 Clty State Nv Zipcode Contact Title First Name Last Name Last Name Contact Phone Cet Latf Longitude Longitude Longitude Longitude Longitude Longitude Assessor's Parcel Number (APN) SIC Sector (to filter SIC Codes): Select Ones Select Ones Select Ones Sichardard Industrial Classification (SIC) Code: County Carson City Car	Discharge Information		D.
Estimated Flow in Gallons (Enter of in oflow) Estimated Begin Date (mm/dd/yyyy) Estimated End Date (mm/dd/yyyy) As applicable, enter the Location for Viewing SWPPP, BMP Plan, or the Location for No Exposure Walver (Required for Stormwater and Subsurface Disposal Permitting) Check if SWPPP Info. is Same as Site Address Line 1 Address Line 2 City State Zipcode Contact Title Mr. First Name Lost Name Contact Phone Location / GIS Information Latitude Longitude Longitude Logitude Assessor's Parcel Number (APN) SIC Sector (to filter SIC codes): Salect One- Standard Industrial Classification (SIC) Code: Salect One- County Camon City This is a substantian of the Location of	150 characters)		
Estimated Begin Date (mm/dd/yyyy) Estimated End Date (mm/dd/yyyy) As applicable, enter the Location for Viewing SWPPP, BMP Plan, or the Location for No Exposure Waiver (Required for Stormwater and Subsurface Disposal Permitting) Check if SWPPP Info. is Same as Site Address Line 1 Address Line 2 Clty State NV 7 Zlpcode Contact Title First Name Last Name Contact Phone Contact Phone Cottact Phone W Cost Lat/ Longitude W YO Sic Sector (to filter Sic Codes): Standard Industrial Classification (SIC) Code: County Carson City Carrow Carson City Carson City Carson City Carson City Carson City Carrow Car			τη
As applicable, enter the Location for Viewing SWPPP, BMP Plan, or the Location for No Exposure Waiver (Required for Stormwater and Subsurface Disposal Permitting) Check if SWPPP Info. is Same as Site	Estimated Flow in Gallons (Enter 0 if	if no flow)	
As applicable, enter the Location for Viewing SWPPP, BMP Plan, or the Location for No Exposure Walver (Required for Stormwater and Subsurface Disposal Permitting) Check if SWPPP Info, is Same as Site Address Line 1 Address Line 2 City State W State Contact Title First Name Last Name Contact Phone Contact Phone Contact Phone W Contact Phone W Contact Phone W Contact Phone W Contact Phone Contact Phone Contact Phone Contact Phone W Contact Phone Contact Pho	Estimated Begin Date (mm/dd/yyyy	()	F
Permitting) Check if SWPPP Info. is Same as Site Address Line 2 City State NV Zipcode Contact Title Mit First Name Last Name Contact Phone Contact Phone Contact Phone W Location / GIS Information Latitude Last Name Assessor's Parcel Number (APN) SIC Sector (to filter SIC codes): Standard Industrial Classification (SIC) Code County Carson City Carson City County	Estimated End Date (mm/dd/yyyy)		
Location / GIS Information Latitude Longitude Assessor's Parcel Number (APN) SIC Sector (to filter SIC codes): Standard Industrial Classification (SIC) Code: County Carson City Carson City	Address Line 2 City State Zipcode Contact Title First Name Last Name		
wi	Latitude Longitude Assessor's Parcel Number (APN) SIC Sector (to filter SIC codes):	Select One-	yo
Wi	(SIC) Code:		CI
	(SIC) Code:		

For the Estimated Begin
Date please select a day in
the future. For the
Estimated End Date please
select the estimated
completion date of your
project

When you select your Sector, it will filter the SIC codes to those within the Sector.

Owner N	ame and Address	Operator	Name and Addre	ess
		✓	Check if Opera	itor is Same
Is the Owner the Permittee?	● YES ○ NO	Is the Operator the Permittee?	● YES (NO
Owner/Company Name	Holmes and Watson	Operator/Company Name		
Address Line 1	221B Baker Street	Address Line 1		
Address Line 2		Address Line 2		
City	London	City		
State	NV V	State	NV 🕶	
Zipcode	000000000	Zipcode		
Contact Title	Mr. V	Contact Title	Mr. 🗸	
First Name	Sherlock	First Name		
Last Name	Holmes	Last Name		
Contact Phone	0000000000	Contact Phone		
Taxpayer ID (TIN)	000000000	Taxpayer ID (TIN)		4
Legal Status	Federal	✓ Legal Status	Federal	
		illing/Invoicing Informat	ion	
	Send Annual Billing	/Invoicing Information to:	● Owner ○	Operator

This page will come up next. Please fill it out completely.



This page will come up next. This is an optional.

If you do not qualify for a no exposure certification waiver, then this screen appears after Section 5. If you qualify for a no exposure waiver skip the next two slides for your instructions.

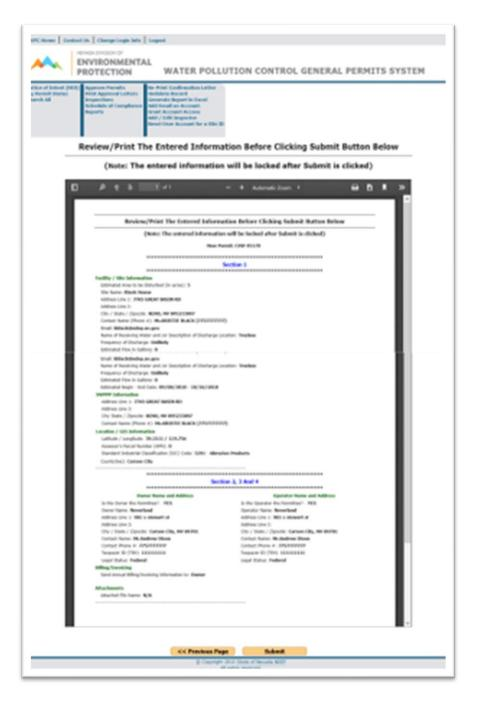
les are allowed. If t ttachment.	here are more than on		plans, BMP Plans, etc.). Only F those files and upload them a
* If the file exceed the NOI.	s 5 MB in size, please	submit hard copies o	of the required documents with
	oad, you must hit the u	pload button after s	electing the file
File to Upload		Browse	Upload Selected File

You may upload a site map here. You do not need to submit or send in the Stormwater Pollution Prevention Plan (SWPPP); the SWPPP should be available on site.

This page will come up next.
Review the information for accuracy. If you need to correct or add information, use the "Previous Page" button.

You may exit the General Permits Database System before completion, but you will need the permit number (located on the third line from the top) to re-enter the application.

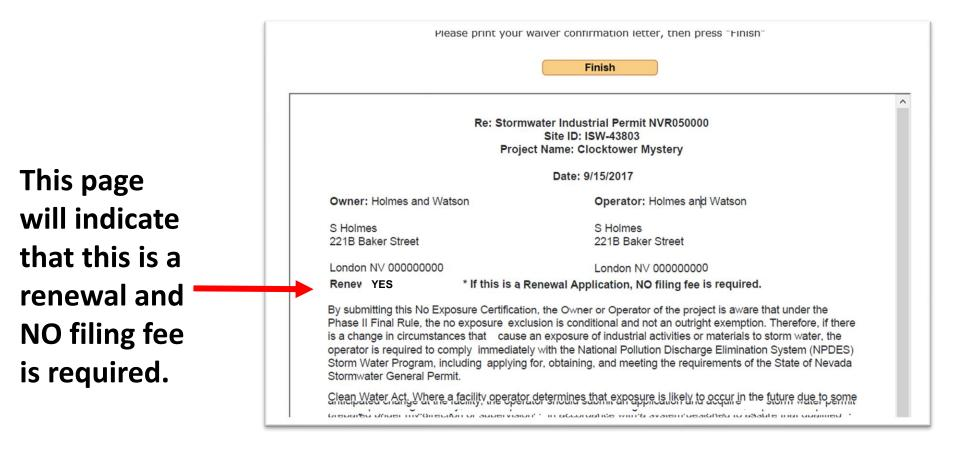
Choosing "Submit" will lock the permit, and no further changes may be made.



Please print the Notice of Intent, sign it with a color other than black, and mail it to the address on the application. No filing fee is required. Do not click Finish until you print the page, or you will have to contact us for your NOI.

Please print your confirmation letter, then press "Finish" Finish Re: Stormwater Industrial Permit NVR050000 Site ID: Project Name: Date: 6/25/2019 This page Owner: Operator: will indicate that this is a Sparks NV 89431 Sparks NV 89431 Renew YES * If this is a Renewal Application, NO filing fee is required. renewal and Submission of this Electronic Notice of Intent constitutes notice that the Permittee identified in this request intends to be authorized by a permit issued by the State of Nevada and has or will comply with the following: **NO** filing fee The Permittee will comply with all applicable permit conditions. 2. The Permittee understands that implementation of all controls required under by a General Permit will begin at the time the permittee commences work on the project identified in this application: is required. 3. The Permittee understands that failure to submit the required \$200.00 fee and this signed Certification Page within 30 days of the electronic submittal will result in failure for eligible coverage under the General Permit; and, 4. That Nevada Administrative Code (NAC) 445A requires that a Permittee (discharger) who is covered If you are qualified for the no exposure certification waiver, this screen appears. Please print the Notice of Intent, sign it with a color other than black, and mail it to the address on the application.

No filing fee is required. Do not click Finish until you print the page, or you will have to contact us for your NOI.



Questions?

Contact:

Bureau of Water Pollution Control Stormwater Branch 775-687-9418 ndep.nv.gov