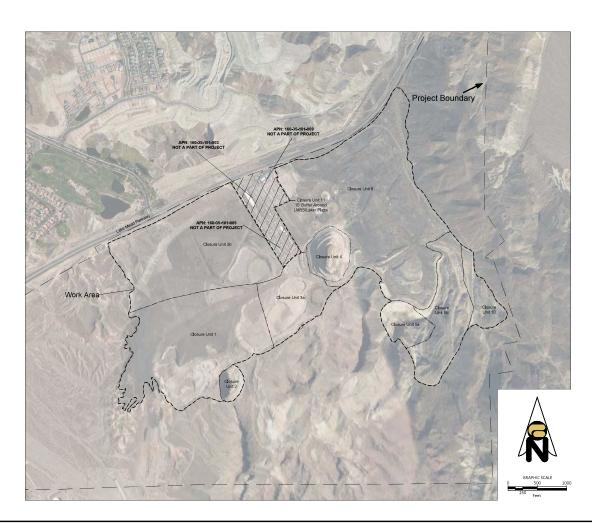
CASSON CITY PERSONNO LANCER LURICO NOTE PRINTE LURICOLA NOTE PRINTE LURICOLA NOTE LURI

REMEDIAL DESIGN TO IMPLEMENT CORRECTIVE ACTION PLAN SOIL AND MINE WASTES THREE KIDS MINE LAKEMOOR VENTURES LLC



| Sheet Index | |
|-------------|--|
| G-1 | Cover Sheet |
| G-2 | Notes |
| G-3 | Demolition Plan |
| G-4 | Existing Topography Within Property Boundary |
| G-5 | Existing Topography Within Property Boundary |
| G-6 | Existing Topography Within Property Boundary |
| G-7 | Proposed Remediation Grading Plan |
| G-8 | Proposed Remediation Grading Plan |
| G-9 | Proposed Remediation Grading Plan |
| G-10 | Final Excavation Plan |
| G-11 | Final Excavation Plan |
| G-12 | Final Excavation Plan |
| G-13 | Laker Plaza and Lake Mead Boat Storage Profiles |
| G-14 | Laker Plaza and Lake Mead Boat Storage Profile Details |
| G-15 | Hydro Pit Liner |
| G-16 | Hydro Pit Liner Cover Grading Plan |
| G-17 | Hydro Pit Liner Details |
| G-18 | Interim Grading Plan |
| G-19 | Interim Grading Plan |
| G-20 | Interim Grading Plan |
| G-21 | Final Grading Plan |
| G-22 | Final Grading Plan |
| G-23 | Final Grading Plan |



- CORRECTIVE ACTION PLAN SOIL AND MINE WASTES, REVISION 1, THREE KIDS MINE, LAKEMOOR VENTURES LLC, OCTOBER 5, 2022, BROADBENT & ASSOCIATES/EA ENGINEERING.
- GEOTECHNICAL REPORT FOR FORMER THREE KIDS MINE SITE, CENTURION CONSULTANTS, JOB NUMBER 22004 AUGUST 19, 2022 (SEALED 3/8/23).
- UPDATED PHASE I ENVIRONMENTAL SITE ASSESSMENT, THREE KIDS MINE AND MILL SITE, BROADBENT & ASSOCIATES, INC., MARCH 12, 2021.
- ASBESTOS SURVEY REPORT REVISION 2, FORMER THREE KIDS MINE FACILITY, FACILITY, BROADBENT & ASSOCIATES, INC., APRIL 6, 2022.

DEMOLITION PLAN

- ABATEMENT OF RACIM AT THE SITE WILL BE PERFORMED BY AN ASSESTOS ABATEMENT CONTRACTOR LICENSED IN THE STATE AND ASSESTOS ABATEMENT CONTRACTOR LICENSED IN THE STATE AND ASSESTOS ABATEMENT CONTRACTOR LICENSED ASSESTOR ASSE
- MUNICIPAL WASTE WILL BE TRANSPORTED OFFSITE FOR DISPOSAL AT A STATE OF NEVADA PERMITTED FACILITY, MUNICIPAL WASTE EXISTING WITHIN THE EXISTING PITS WILL NOT BE REMOVED.
- MINE STRUCTURES (CONCRETE) WILL BE DEMOLISHED AND DISPOSED ON ONSITE AS DEEP FILL IN THE A-B PIT, HYDRO PIT, AND HULIN PIT. OTHER CONSTRUCTION MATERIALS (WOOD, METAL, AND BUILDING DEBRIS) WILL BE SEPARATED AND TRANSPORTED OFFSITE FOR DISPOSAL.
- BUNKER FUEL THAT MAY EXIST AT THE FORMER FUEL AREA WILL BE MIXED WITH SOIL UNTIL SOLID, CHARACTERIZED, AND DISPOSED OF OFF SITE AT A STATE OF NEVADA PERMITTED FACILITY.
- IF LIQUIDS ARE FOUND, THEY WILL BE VACUUMED OUT AND CONTAINERIZED, CHARACTERIZED, AND DISPOSED OF OFFSITE AT A STATE OF NEVADA PERMITTED FACILITY.

GEOTECHNICAL NOTES

- 1. ALL GRADING SHALL CONFORM TO THE GEOTECHNICIAN REPORT: ENGINEER: CENTURION CONSULTANTS
- DATE: AUGUST 19, 2022 (SEALED MARCH 8, 2023) JOB NUMBER: 22004
- THE PIT FILLING OPERATION SHALL BE MONITORED BY A
 CONTINUOUS BASIS BY A THIRD—PARTY INSPECTOR WITH A G-B
 DESIGNATION BY THE CLARK COUNTY BUILDING DEPARTMENT.

STANDARD GENERAL NOTES

- ALL CONSTRUCTION SHALL CONFORM TO THE UNIFORM STANDARD SPECIFICATIONS FOR PUBLIC WORKS CONSTRUCTION, OFFSITE IMPROVEMENTS, CLARK COUNTY AREA, NEVADA, (CURRENT EDITION), AND THE UNIFORM STANDARD DRAWNOS FOR PUBLIC WORKS CONSTRUCTION, OFFSITE IMPROVEMENTS, CLARK COUNTY AREA, NEVADA, CURRENT EDITION.
- APPLICATION FOR INSPECTION BY THE CITY OF HENDERSON PUBLIC WORKS SHALL BE MADE BY THE CONTRACTOR AT LEAST 24 HOURS BEFORE THE INSPECTION SERVICES WILL BE REQUIRED, 267–3144.
- 3. WORK IN PUBLIC STREETS, ONCE BEGUN, SHALL BE PROSECUTED TO COMPLETION WITHOUT DELAY SO AS TO PROVIDE MINIMUM INCONVENIENCE TO ADJACENT PROPERTY OWNERS AND TO THE TRAVELINE PUBLIC.
- 4. THE CONTRACTOR SHALL TAKE ALL NECESSARY AND PROPER PRECAUTIONS TO PROTECT ADJACENT PROPERTES FROM ANY AND ALL DAMAGE THAT MAY OCCUP FROM STORM WATER RUNGEF AND/OR DEPOSITION OF DEBRIS RESULTING FROM ANY AND ALL WORK IN CONNECTION WITH SUBDIVISION CONSTRUCTION.
- PRODE TO FINAL ACCEPTANCE, BOIND RELEASES, AND A SERTIFICATE OF OCCUPANCY, A CERTIFICA IGNEE AS—BUT TORANDO WIST BE SUMMITTED TO THE CITY OF HENDERSON. AS—BUILT MINIST SHOW ALL CHANGES AND ACTULAL FIELD LOCATIONS, IN THE ABSPICE OF CHANGES, A COPY OF APPROVED DRAWNOS WILL BE REQUIRED STATING "INSTALLED AS PER DRAWNOS" AND CERTIFICA SUCH BY THE OCCUPANCE OF CHANGES.
- 6. CONTRACTOR SHALL PROWDE ALL NECESSARY HORIZONTAL AND VERTICAL TRANSTION BETWEEN NEW CONSTRUCTION AND EXISTING SUBFACES TO PROWDE FOR PROPER DRAINAGE AND OF INCRESS AND ECRESS TO SAID CONSTRUCTION. THE EXTENT OF TRANSTIONS IS TO BE DETERMINED BY THE CITY ENGINEER.
- 7. EXISTING UTILITES ARE LOCATED ON PLANS FOR THE CONVENIENCE OF THE CONVINCATION ONLY. THE CONVINCATION SHALL BEAR FULL RESPONSIBILITY FOR THE PROTECTION OF UTILITIES AND THE ENGINEER BEARS NO RESPONSIBILITY FOR UTILITIES NOT SHOWN ON THE PLANS OR NOT IN THE LOCATION SHOWN ON THE PLANS. THIS INCLUDES ALL SERVICE LIATERS OF MAY KIND.
- POWER POLES AND/OR OTHER EXISTING FACILITIES NOT IN PROPER LOCATION BASED ON PROPOSED IMPROVEMENTS SHOWN HEREON WILL BE RELOCATED AT NO EXPENSE TO THE CITY OF HENDERSON.
- 9. EARTHWORK SHALL BE PERFORMED IN ACCORDANCE WITH THE GEOTECHNICAL REPORT
- 10. PROTECTION AND REPLACEMENT OF SURVEY MONUMENTS OF PROPERTY STAKES NOT DELINEATED ON THE CONTRACTOR PRAWINGS SHALL BE THE CONTRACTOR'S RESPONSIBILITY REPLACEMENT OF SURVEY MONUMENTS OR PROPERTY STAKES SHALL BE DONE TO THE CITY OF HENDERSON SURVEY DIVISION'S SATISFACTION AND AT NO COST TO THE CITY OF HENDERSON
- 11. AFFECTED UTILITY COMPANIES SHALL BE NOTIFIED AT LEAST TWO (2) WORKING DAYS PRIOR TO COMMENCEMENT OF CONSTRUCTION.
- 12. CALL BEFORE YOU DIG, 1-800-227-2600.
- MODIFICATIONS TO EXISTING UTILITIES SHALL CONFORM TO THE OWNER'S UTILITY STANDARDS AND SPECIFICATIONS.
- 14. THE CONTRACTOR SHALL TAKE REASONABLE MEASURES TO PROTECT EXISTING IMPROVEMENTS FROM DAMAGE AND ALL SUCH IMPROVEMENTS DAMAGED BY TO CONTRACTOR'S OPERATION SHALL BE REPAIRED OR RECONSTRUCTED TO THE ENGINEER'S SATISFACTION AT THE EXPENSE OF THE CONTRACTOR.
- 15. IF SEWER OR WATER LINES WITHIN THE PUBLIC UTILITY EASEMENTS REQUIRE REPAIRS, ALL SUCH REPAIRS WILL BE DONE IN ACCORDANCE WITH THE CITY OF HENDERSON'S UTILITY DEPAYMENT STANDARDS.
- 16. IF SIGNS ARE PRESENT ON THIS CONSTRUCTION SITE, PLEASE CONTACT THE SIGN COMPANY LISTED ON THE SIGN 24 HOURS PRIOR TO COMMENDING CONSTRUCTION IN THE SIGN SLOCATION CITY OWNED AND CITY SPONSORED SIGN (KIDSKS) SMALL BE REMOVED AND REPLACED FOLLOWING CONSTRUCTION IN THE REPORT OF SIGNAL AND CONTRACTOR HAVING TO REMOVE A SIGN, WHICH WAS DAMAGED PRIOR TO THE CONTRACTOR HOUSE OF BEMOVE A SIGN, WHICH WAS DAMAGED PRIOR TO THE CONTRACTOR COLUMN THE SITE, SHALL ARRANGE FOR VERIFICATION OF PREVIOUSLY VERRIED BY A CITY INSPECTOR PRIOR TO REMOVAL ALL SIGNS NOT PREVIOUSLY VERRIED BY A CITY INSPECTOR PIALL BE ASSUMED TO BE IN UKL.—WEN COMMENT OF REMOVAL.
- 17. STANDARDS FOR ANALYSIS AND DESIGN OF STORM DRAINAGE FACILITIES WILL CONFORM TO CLARK COUNTY REGIONAL FLOOD CONTROL DISTRICT'S HYDROLOGIC CRITERIA OND DRAINAGE DESIGN MANUAL.

FIGURE DESCRIPTIONS

C-4,5,6 - EXISTING TOPOGRAPHY WITHIN PROPERTY BOUNDARY - EXISTING TOPOGRAPHY WITH FLIGHT DATE OF JUNE 14, 2007.

G=7.8.9 - PROPOSED REMEDIATION GRADING PLAN - EXCAVATION OF THE AREAS TARGETED FOR REMEDIATION DOWN TO THE 1917 TOPOGRAPHY, BEFORE MINING ACTIVITIES COMMENCE AT THE SITE, INCLUDION TAILINDS, THE ORF YARD, SURFACE SCRAPINGS FROM THE MILL AREA, AND SOME WASTE ROCK OUTSIDE THE CENTRAL VALIETY AREA.

C=10,11,12 = FINAL EXCAVATION GRADING PLAN = THE FINAL FOOTPRINT OF THE EXCAVATION ACTIVITIES INCLUDING ADDITIONAL EXCAVATION REQUIRED BEYONG THE PROPOSED REMEDIATION PLAN TO ALLOW FOR 10 FEET OF COVER.

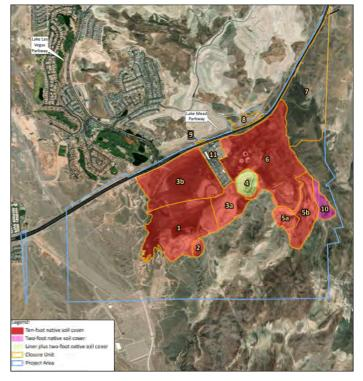
4. G-13,14 - LAKER PLAZA AND LAKE MEAD BOAT STORAGE PROFILES - THE GRADING REQUIRED AT THE PERMETER OF THE LP AND LMBS PARCELS TO MATCH THE FINAL EXCAVATION PLAN AND THE FINAL GRADING PLAN.

G-15,16,17 - HYDRO PIT LINER, FINAL GRADING PLAN, AND DETAILS - LINER DESIGN AND SUBDRAIN SYSTEM PROVIDED.

G-18,19,20 - INTERIM GRADING PLAN - FINAL GRADING PLAN OF THE DEVELOPMENT LOWERED BY 10 FEET.

G-21,22,23 - FINAL GRADING PLAN - FINAL GRADING PLAN OF THE DEVELOPMENT, INCLUDING 10 FEET OF NATIVE SOIL COVER.

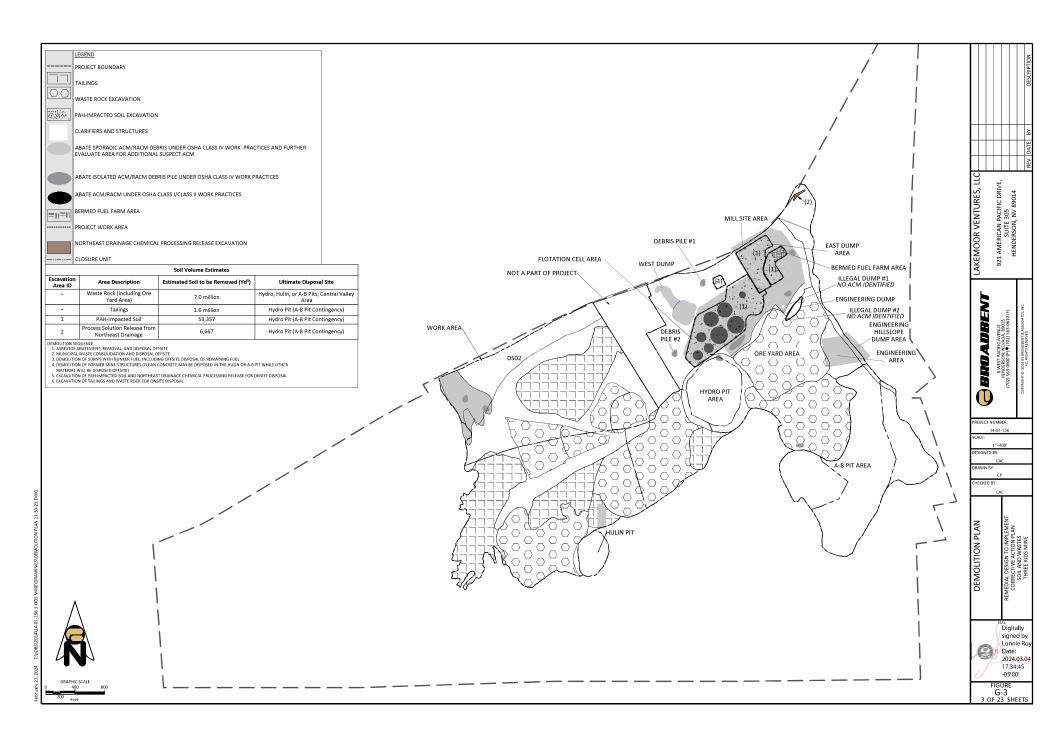
10-FOOT COVER

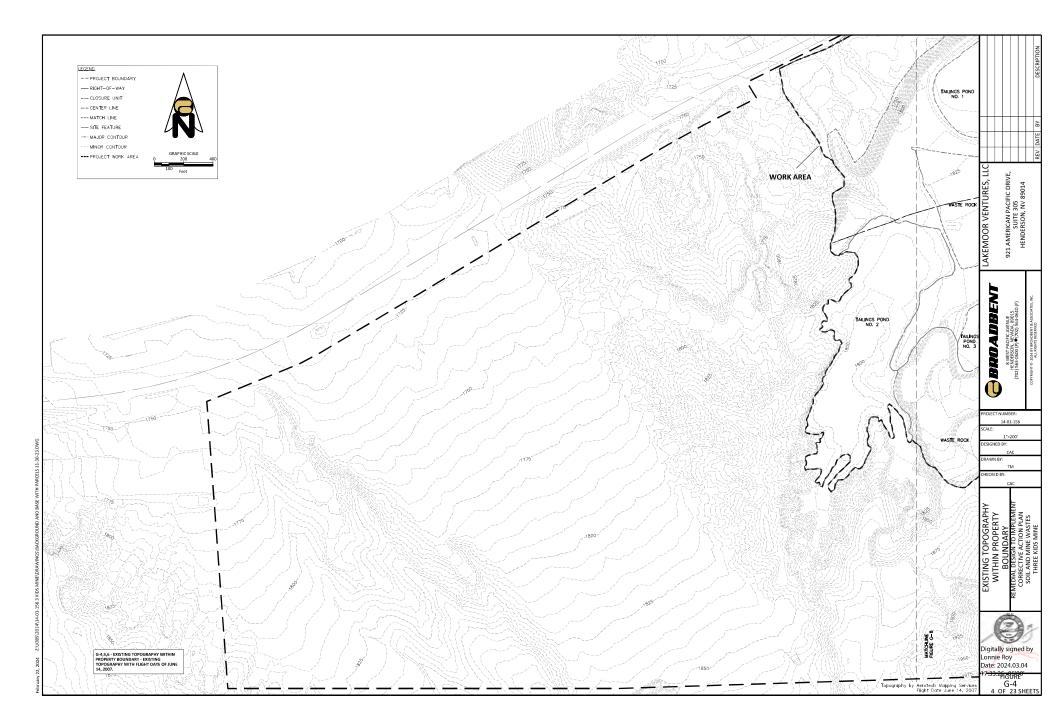


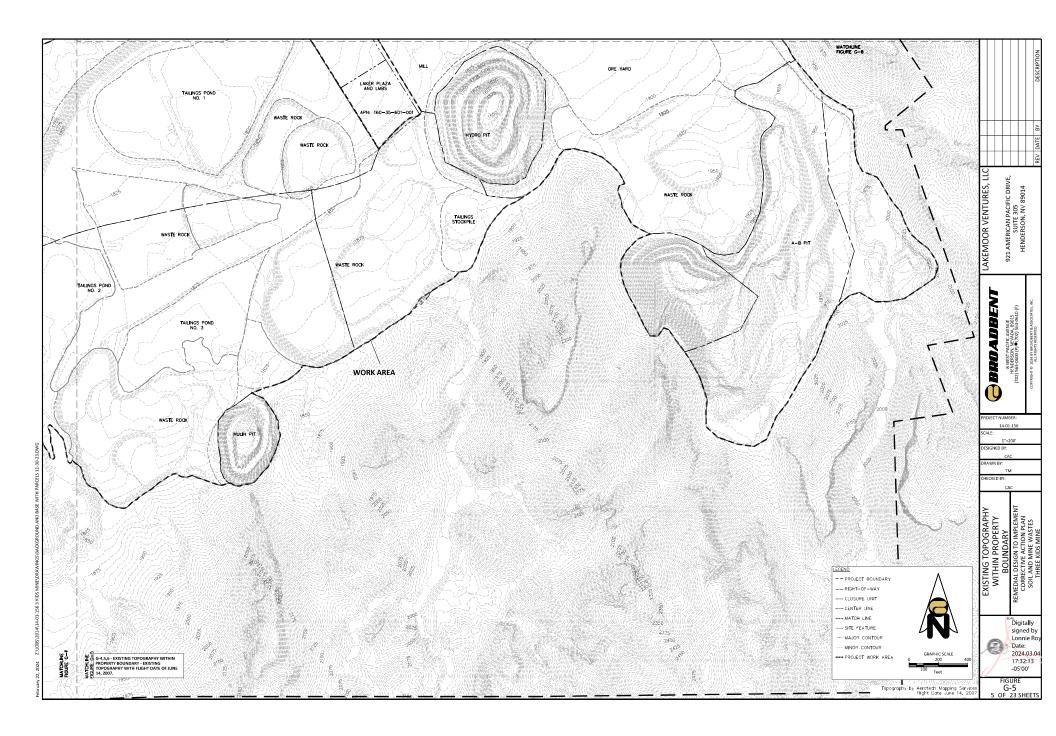


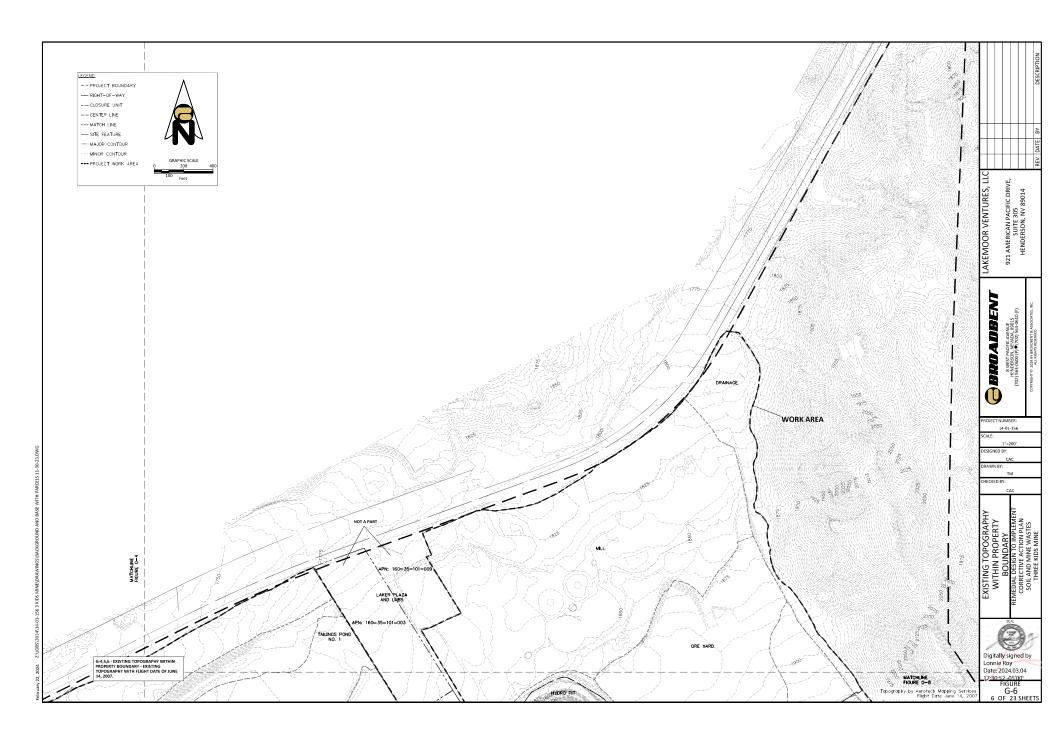
HENDE

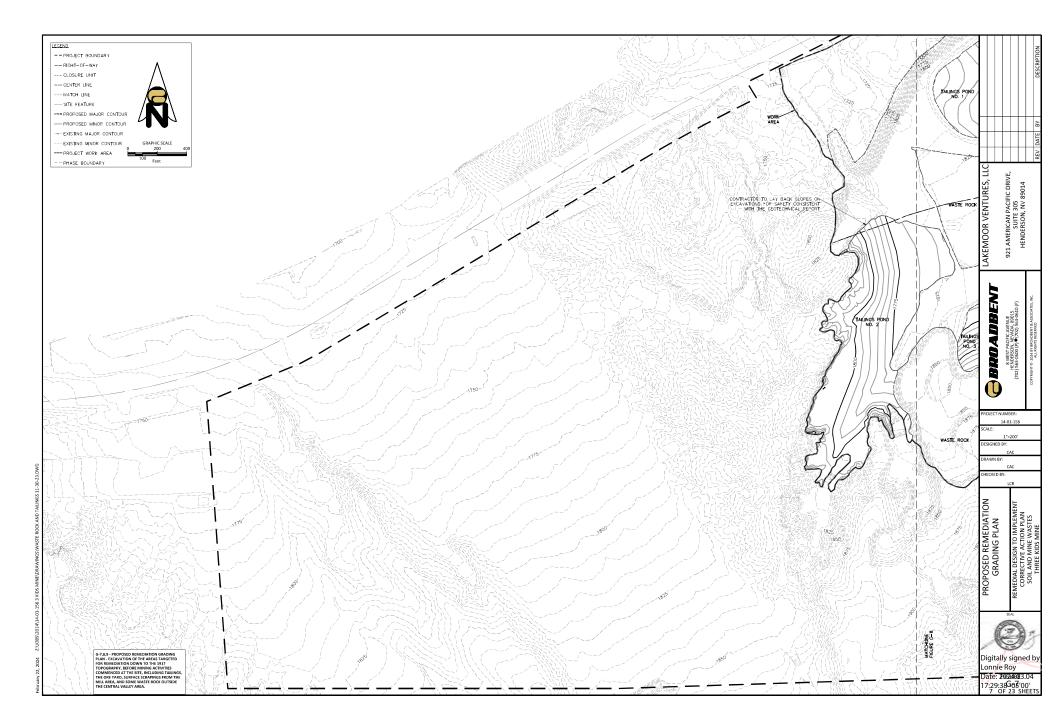
921

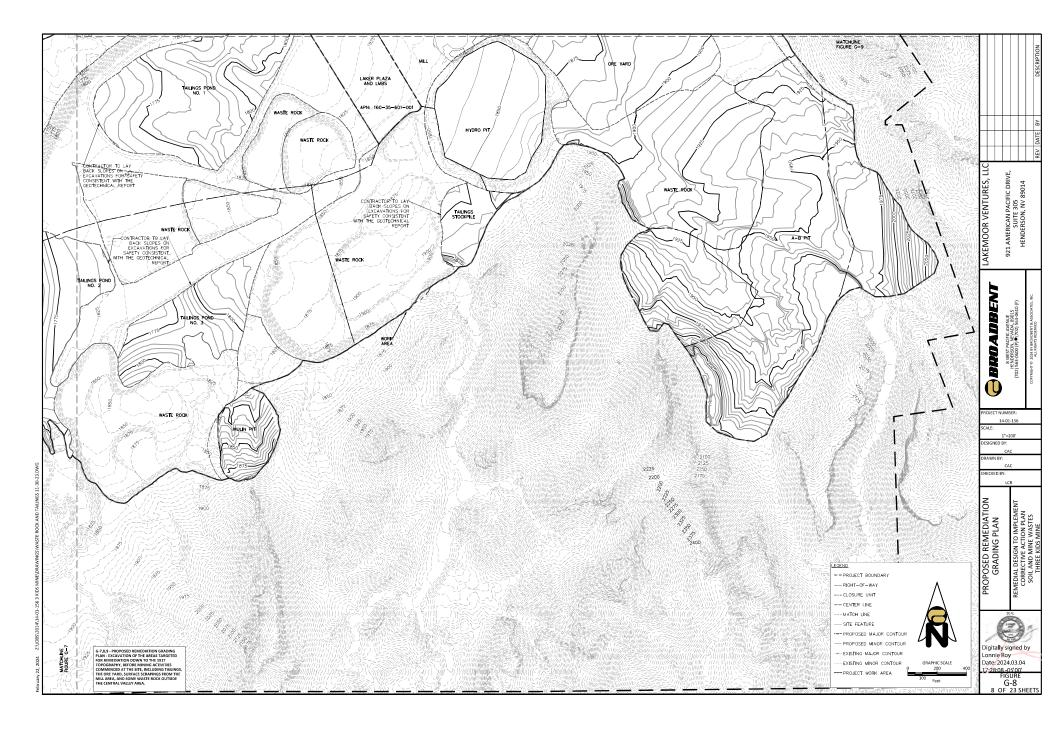


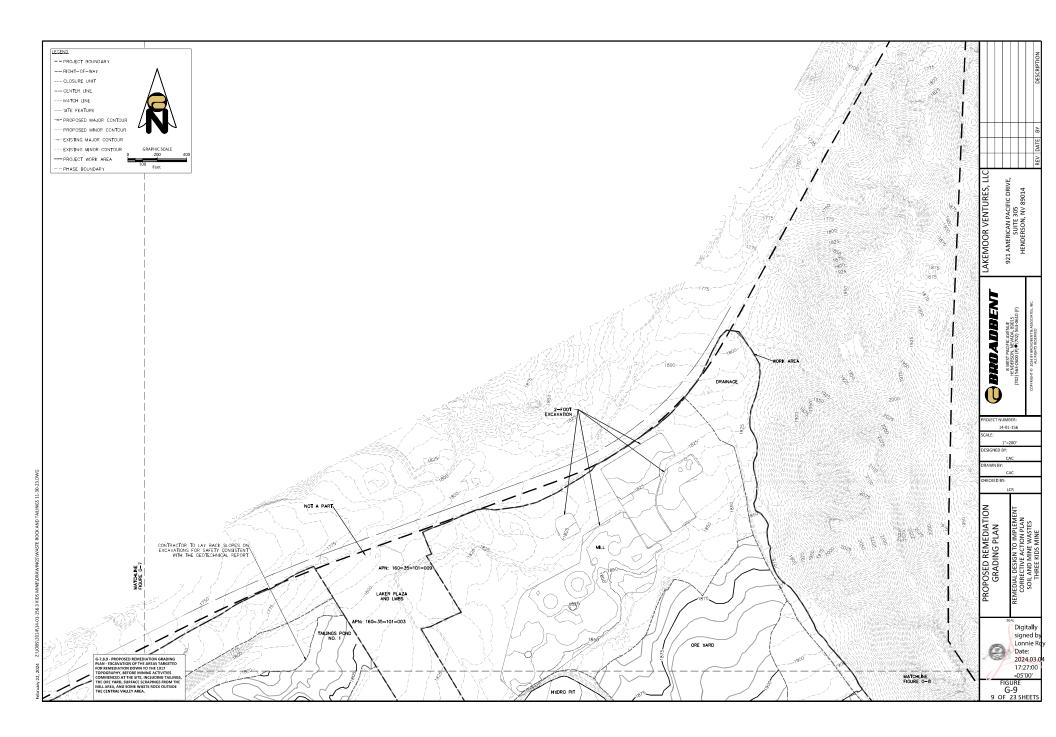


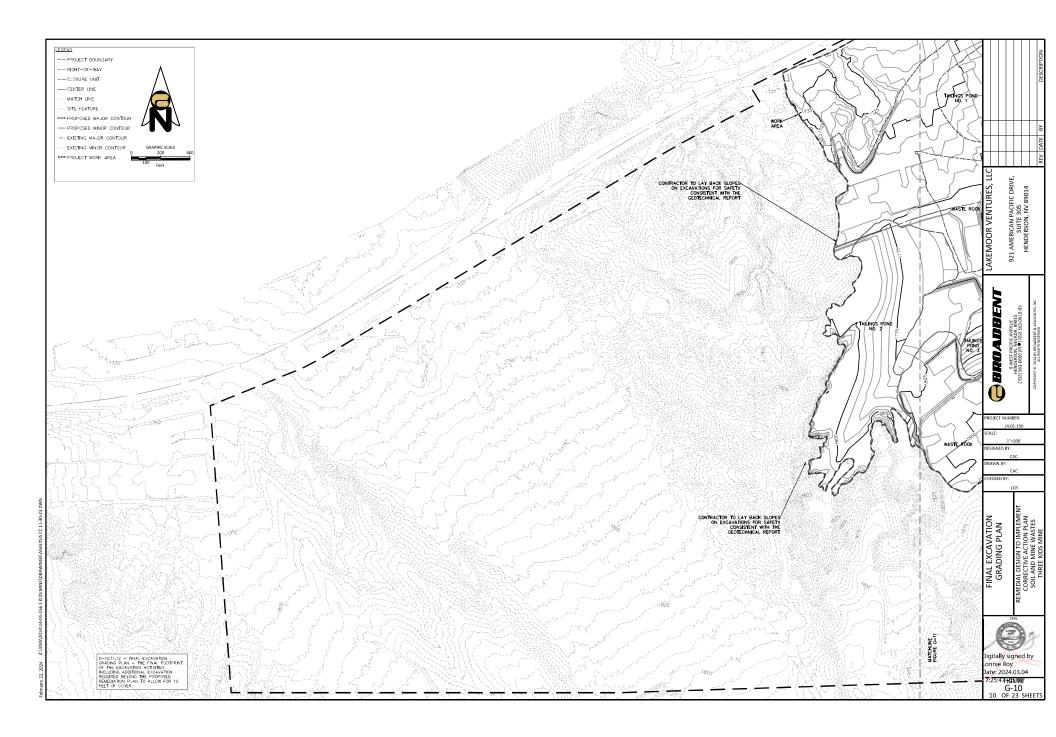


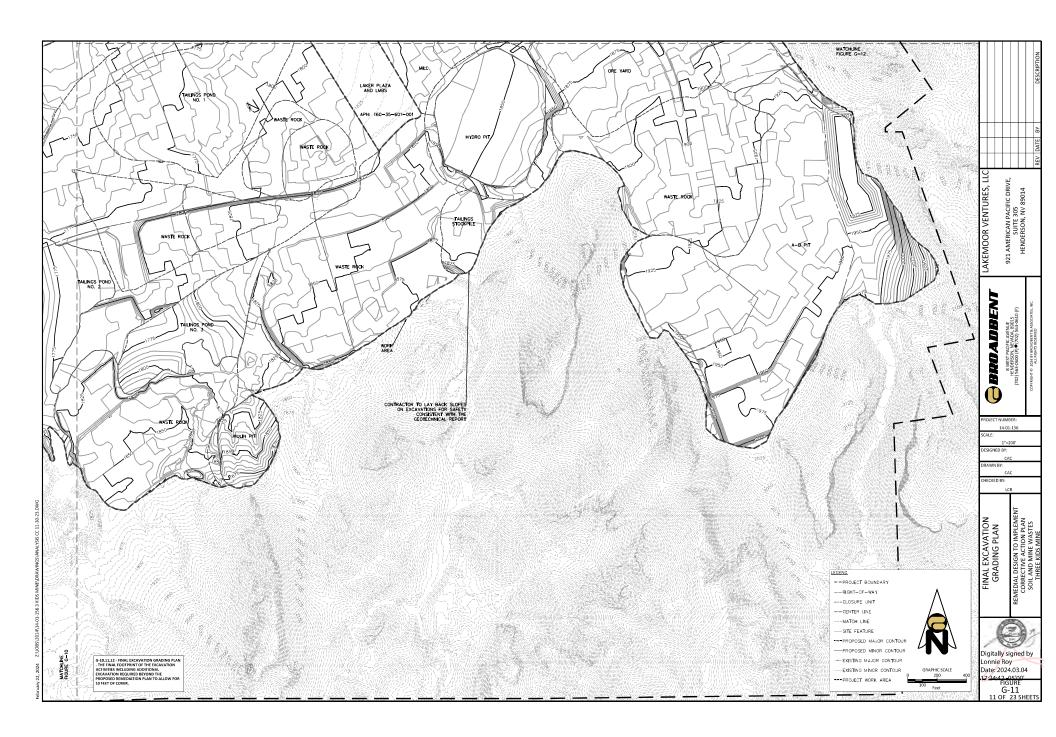


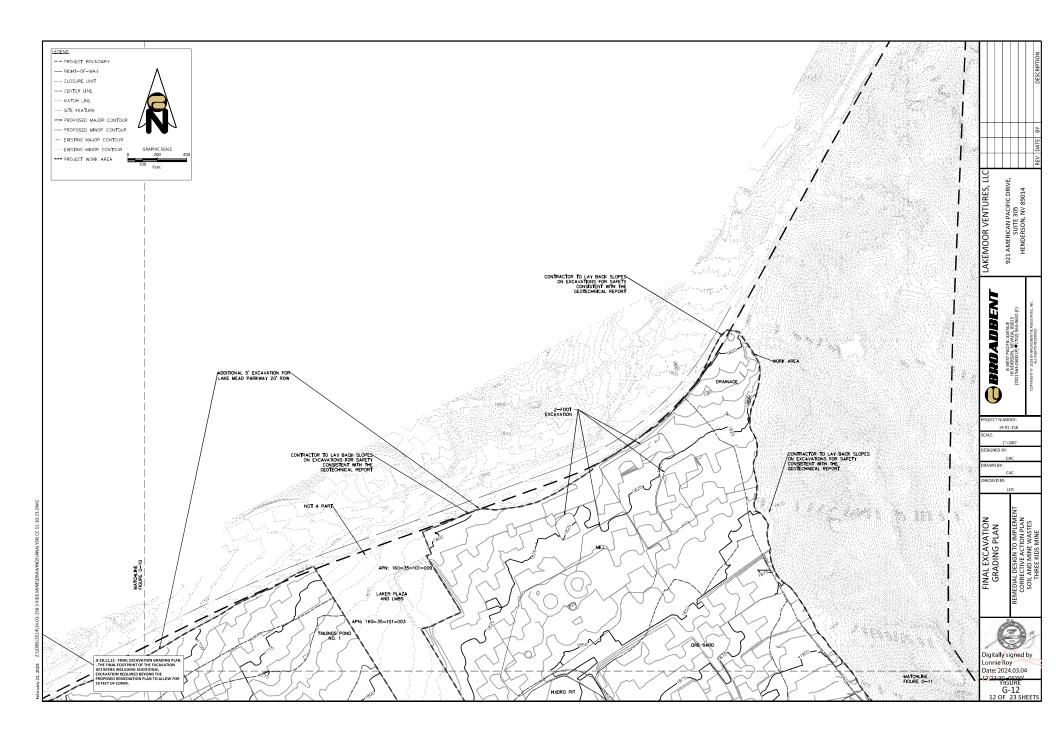


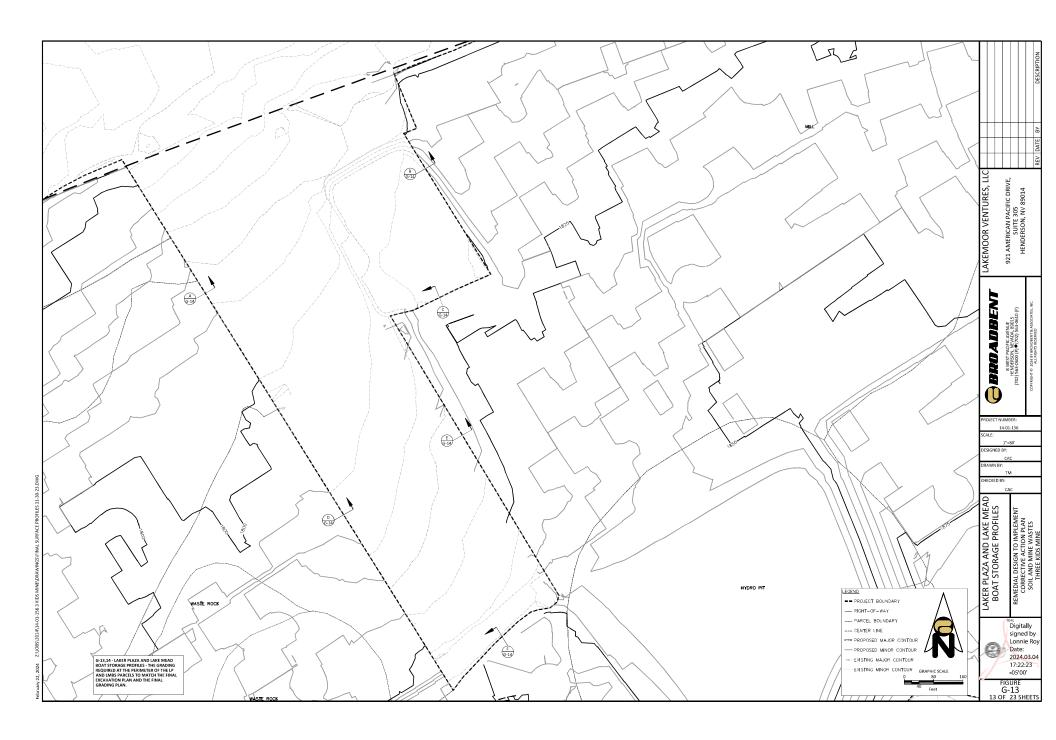


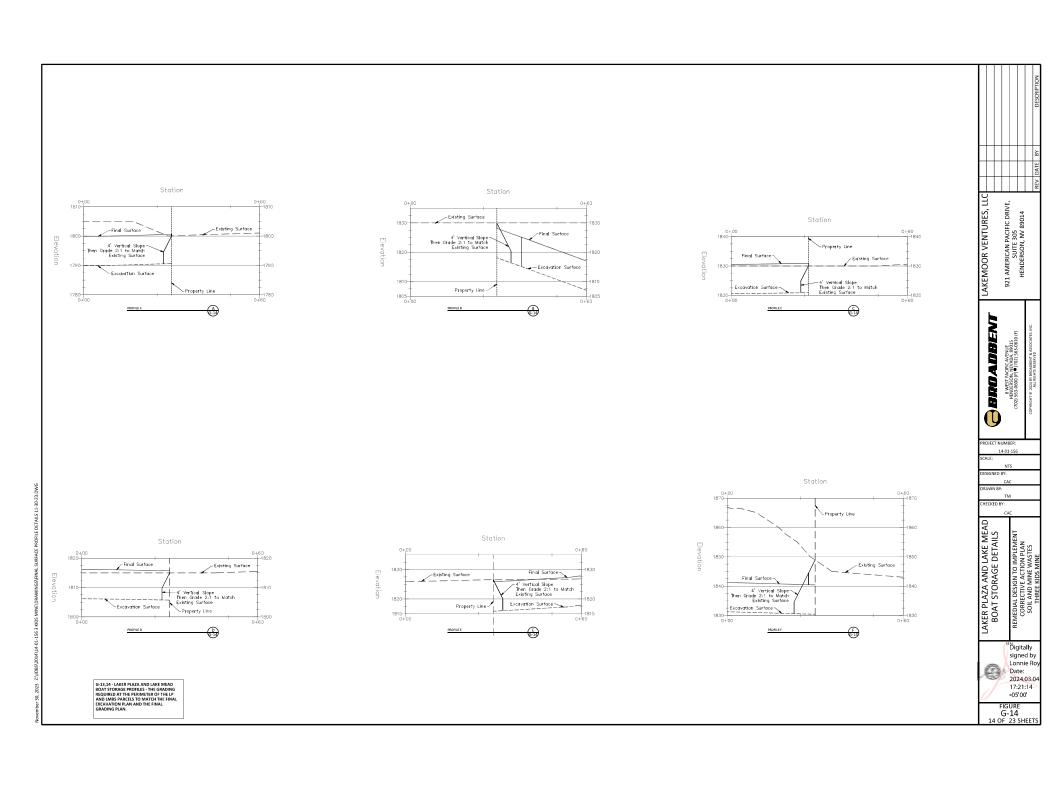


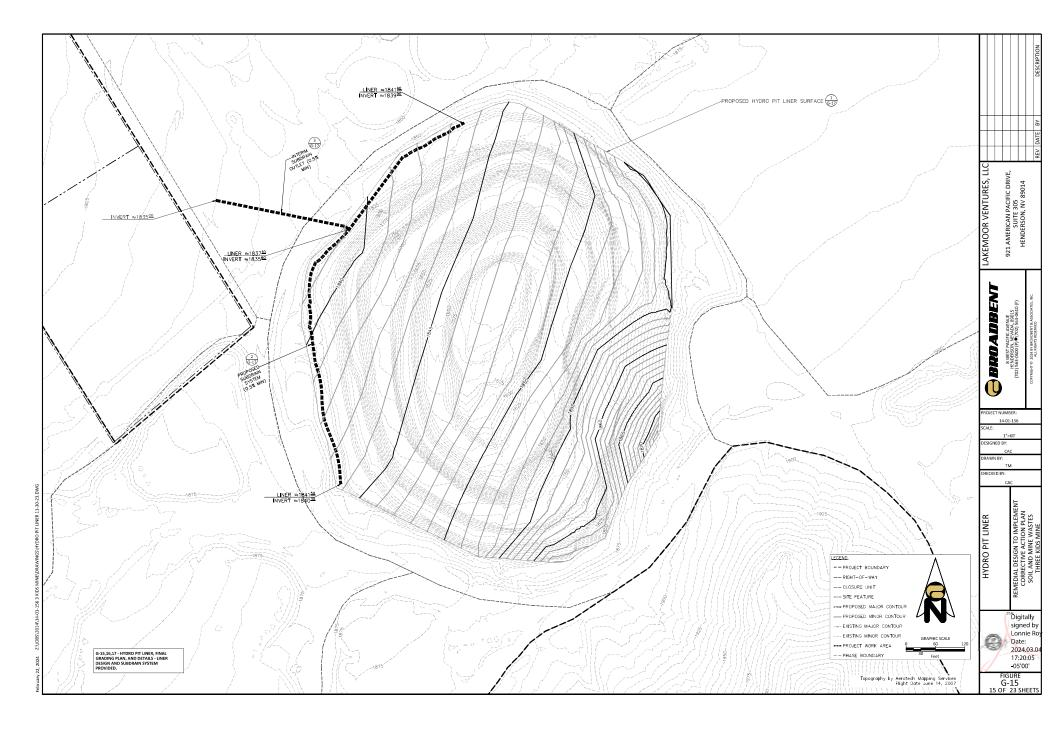


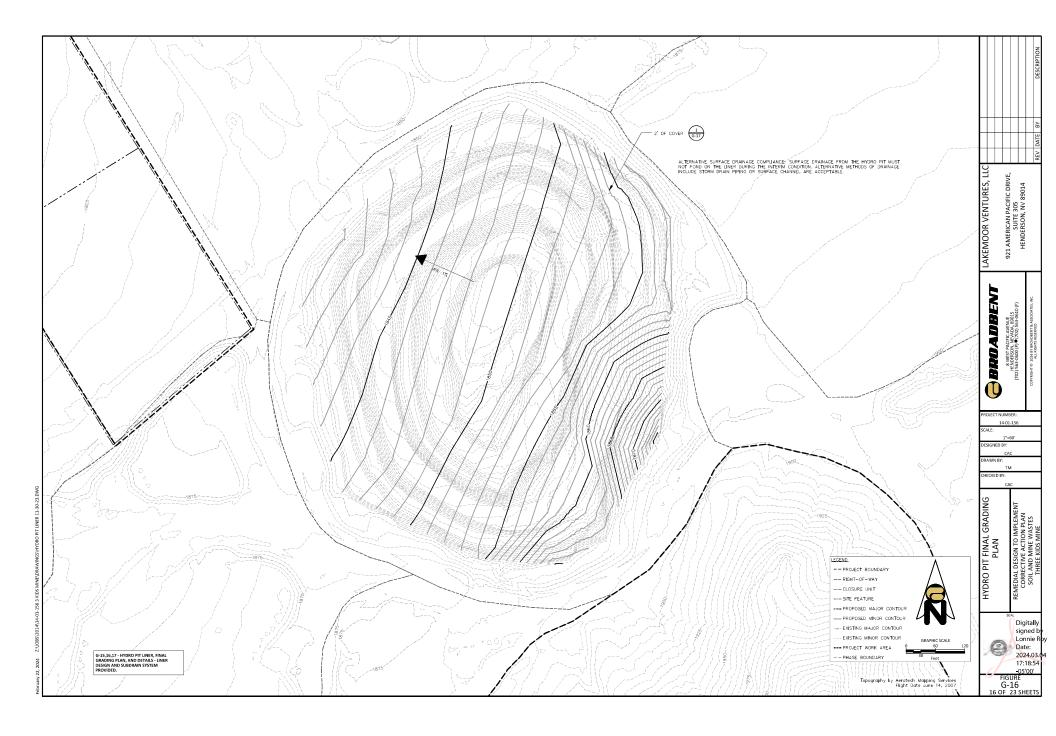


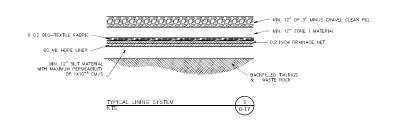






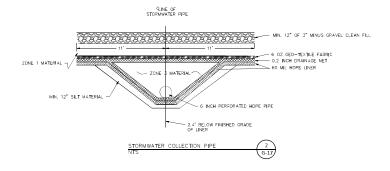


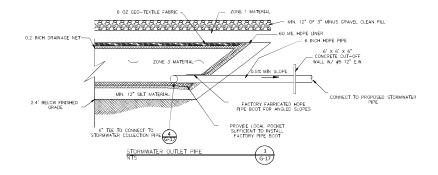


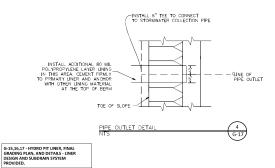


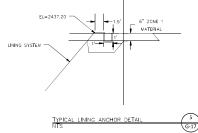
CONSTRUCTION NOTES

- ZONE 1 MATERIAL SHALL BE PROCESSED OR NATURAL MATERIAL WITH 100X PASSING A \$" SIEVE NO CRUSHED STONE, PARTICLES MUST BE SUB-ADJOLAR TO ROUNDED AND FREE OF ORGANICS AND DEBRIS OF ANY NIND. UNFORMITY COEFFICIENT OF 1:9 TO 2:4 AND COMPACTED TO 90X PER ASTM D1657.
- ZONE 3 MATERIAL SHALL BE PROCESSED OR NATURAL MATERIAL WITH 100% PASSING A \$ " SIEVE AND 100% RETAINED ON THE \$ " SIEVE, NO CHUSHED STONE, PARTICLES WUST BE SIB—ANDILAR TO ROUNDED AND FREE OF ORGAINS AND DEBRIS OF ANY INDO, UNIFORMITY COEFFICIENT OF 1,9 TO 2.4
- THE CONTRACTOR SHALL BACKFILL AND FINAL GRADE ALL CUT OR FILL SLOPES TO MATCH EXISTING CONDITIONS TO THE SATISFACTION OF THE ENGINEER.
- 4. THE CONTRACTOR IS RESPONSIBLE FOR ALL CONSTRUCTION SURVEYING, ANY DEVIATIONS FROM EXISTING GRADES AS SHOWN ON THE PLANS SHALL BE IMMEDIATELY REPORTED TO THE ENGINEER.
- S. REAG OF STOCKINED MATERIAS WITHIN THE CONSTRUCTION AREA ARE TO BE TREATE IN SUCH A MANIES AS TO PREVENT MEMBERS THE REPORT OF STORM WITH CONDITIONS OF RAINFALL. THE CONTRACTOR IS TO SWEET ON A DAILY BASIS RODWAYS THAT ARE ALONG ITS ROUTES AND IMMEDIATELY CLEAN UP MUD THAT FALLS ON ANY PAMEMENT OUTSIDE OF ITS LIBITS OF CONSTRUCTION OF HAULING ACTIVITIES.
- SOILS PREPARATION SHALL CONFORM TO THE REQUIREMENTS OF THE GEOTECHNICAL REPORT FOR FORMER THREE KIDS MINE SITE, CENTURY CONSULTANTS, JOB NUMBER 22004 AUGUST 19, 2022.
- IMPERMEABLE LAYER CONSISTS OF SILT/CLAY MATERIAL WITH A PLACED PERMEABILITY OF NO GREATER THAN 1X10⁻⁵ CM/S.









921 AMERICAN PACIFIC DRIVE, SUITE 305 HENDERSON, NV 89014

C

LAKEMOOR VENTURES,

BROADBEN 8 WEST PACIFIC AVENUE HENDERSON, NEVADA, 89015 (702) 563-0600 (P) ♥ (702) 563-0610

14-01-156

HECKED BY:

RECTIVE ACTION PLAN
AND MINE WASTES HYDRO PIT LINER DETAILS

> "Digitally signed by Lonnie Ro Date: 2024.03.04 17:17:39 -05'00'

FIGURE G-17 17 OF 23 SHEET

